Petrochemistry and Geochemistry of Tertiary Volcanic Rocks, Northern Coast of King George Island, West Antarctica

Zheng Xiangshen and Krzysztof Birkenmajer*

Institute of Geology, Chinese Academy of Sciences, Beijing , 100029 China *Institute of Geological Sciences, Polish Academy of Sciences, Senacka 3, 31-002 Krakow, Poland

Abstract: Tertiary volcanic rocks which constitute the Fildes Block along the northern coast of King George Island (South Shetland Islands, West Antarctica) include basalt, basaltic andesite, andesite and dacite effusives (Fildes Peninsula Group, FPG), basaltic and andesitic plugs (Admiralty Bay Group, ABG). Plutonic rocks of the Wegger Peak Group (WPG) in this study were collected from Barton Horst near North Foreland. Most of basic lavas are porphyritic with plagioclase and augite phenocrysts. Rare orthopyroxene is found in andesite and dacite is usually finely crystalline. The component of plugs is much similar to the effusives although it contains less phenocrysts. As shown in majors and traces discrimination plots, all the effusives and intrusives which have higher Al₂O₃ content, are subalkaline rocks following a calc-alkaline trend. The REE abundance increases with increasing SiO₂ content. All chondrite-normalized REE patterns show light rare earth element enrichment and parallel to each other indicating calc-alkaline characteristics and close affinity of the magmas. Comparing with primary mantle composition, the rocks are rich in LIL element and have the same varying patterns as shown by the REE. The ⁸⁷Sr/⁸⁶Sr and ¹⁴³Nd/¹⁴⁴Nd ratios of four samples of FPG and two ABG plugs are about 0.7034 and 0.5128, respectively. All plots of rocks are distributed along the mantle array in ¹⁴³Nd/¹⁴⁴Nd vs ⁸⁷Sr/⁸⁶Sr isotope correlation diagram, near the Prevalent Mantle area and plot together. The average ε_{Nd} value of rocks is +6±, implying these rocks did not undergo any crust contamination and might be derived from the same primary magma source. Almost no changes in ⁸⁷Sr/⁸⁶Sr ratio has been observed when SiO₂, K₂O, 1/Sr, Rb, Th, Sm of the rocks increased. The distribution of all the rocks on Ce/Yb-Ce and Th/Ta-Th correlation diagrams follows same trend with the slope over zero. It can be concluded that the volcanic rocks of the FPG lavas and the ABG plugs, as well as the WPG granodiorites, are all of calc-alkaline characteristics, being part of the South Shetland magmatic arc. They might have been generated directly by partial melting of upper mantle, being associated with the same simple magma source that resulted from the Mesozoic to Cenozoic volcanism controlled by the subduction of proto-Pacific oceanic crust beneath the Antarctic Plate.

Key words: volcanic rocks, petrochemistry, geochemistry, King George Island, Antarctica

INTRODUCTION

The northern coast of King George Island is largely covered by ice sheet, with only a few small magmatic rock exposures. The samples used in this paper were collected by the second author in 1980/81 along the northern coast of King George Island, between Fildes Peninsula and North Foreland, from onshore and offshore exposures (Figs. 1, 2). The majority of these sites were visited during helicopter flights, the only means of geological work along this dangerous glaciated coast. Systematic studies on petrography, petrochemistry, isotope geochemistry and chronology have been carried out by the Sino-Polish collaborative program recently. This paper is the first publication about the petrochemical features and the geochemical characters of the volcanics in northern coast of

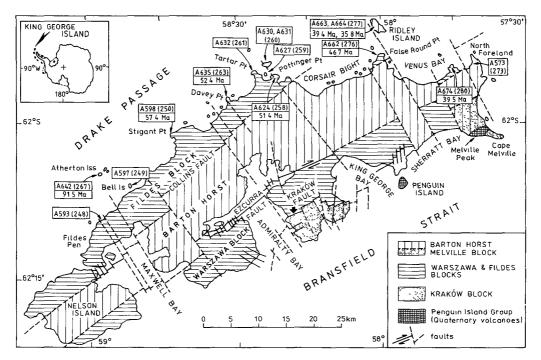


Fig. 1. Location of investigated samples against tectonic structure of King George Island (Birkenmajer, 1993). Numbers of sites and samples, and radiometric dates—as in Table 1.

King George Island.

GEOLOGICAL SETTING

The effusive volcanic rocks and associated hypabyssal and plutonic intrusions of the South Shetland Island arc are related to the subduction of proto-Pacific oceanic crust beneath the Antarctic continental margin during late Mesozoic through late Tertiary (130 to 14 Ma), with renewal of activity since Pleistocene. The magmatism was younging northeastwards along the arc's length (Pankhurst and Smellie, 1983; Smellie *et al.*, 1984; Birkenmajer *et al.*, 1986a).

King George Island lies in the middle of the South Shetland Islands arc. It consists mainly of Late Cretaceous through Oligocene terrestrial basaltic and andesitic lavas and associated pyroclastic rocks and plant-bearing volcaniclastic deposits, moreover of small-size andesitic and basaltic hypabyssal plugs, and moderate-size granodioritic through gabbroic plutons. Eocene through Miocene terrestrial glacial and fossiliferous glaciomarine deposits and associated volcanics occur only along the southeast coast of the island.

The ages of these rocks have been determined mainly on numerous K-Ar, subordinately ⁴⁰Ar/³⁹Ar and Rb-Sr dating of magmatic rocks, whenever possible supplemented by palaeontological dating (see, e.g., Grikurov *et al.*, 1970; Birkenmajer and Narebski, 1981; Birkenmajer *et al.*, 1983a, b, 1985, 1986a-c, 1988, 1990; Pankhurst and Smellie, 1983; Smellie *et al.*, 1984; Soliani *et al.*, 1988; Kawashita and Soliani, 1988; Zheng *et al.*, 1989, 1990; Pirkenmajer, 1989a, b; Cao, 1989, 1990, 1992; Shen, 1989; Zhu *et al.*, 1992; Li *et al.*, 1992).

King George Island consists of several tectonic blocks bounded lengthwise by the NE-SW-trending strike-slip faults (Fig. 1). The axial upthrust Barton Horst is bounded in the south by the downthrown Warszawa Block and the Krakow Block, and in the north by the downthrown Fildes Block. These blocks are traversed by a younger system of strikeslip faults trending NW-SE (Birkenmajer, 1983, 1989b). The northern coast of King George Island, between Fildes Peninsula in the west and North Foreland in the east (Fig. 2) exposes the eastern

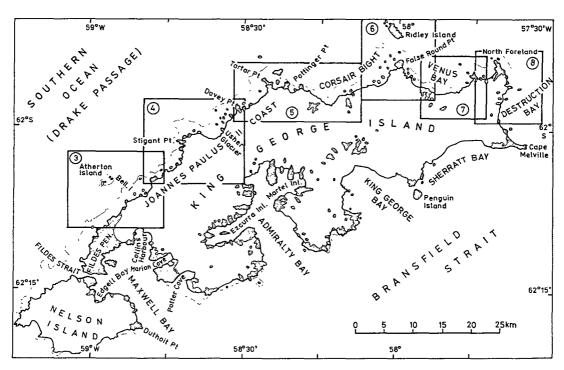


Fig. 2. Location of Figs 3-8 in King George Island. Ice-free areas stippled

parts of the Fildes Block and the Barton Horst (Fig. 1). The Fildes Block, between Fildes Peninsula and Pottinger Point (Figs 3-5), and at Venus Bay (Figs 6, 7), consists mainly of basaltic to andesitic effusives belonging to the Fildes Peninsula Group (FPG), cut by infrequent hypabyssal basaltic and andesitic plugs and dykes belonging to the Admiralty Bay Group (ABG). The Barton Horst at Corsair Bight, and between Venus Bay and North Foreland (Figs 2, 5-8), is built mainly of altered Early Tertiary volcanics (Martel Inlet Group) intruded by moderate-size diorite and granodiorite plutons of the Wegger Peak Group (WPG).

NEW RADIOMETRIC DATING

New radiometric dating (⁴⁰Ar/³⁹Ar and K-Ar) was performed in the Institute of Geology, Chinese Academy of Sciences (Hu *et al.*, 1995a, b) on samples of andesitic lavas from 4 sites (FPG), and of basaltic plugs from 2 sites (ABG), collected by Birkenmajer in 1980/81 (Table 1; Figs 1-8).

The andesite lavas of the Fildes Peninsula Group (Table 1) ranged in 40 Ar/ 39 Ar age between 57.4 ± 0.7 Ma and 41.9 ± 1.8 Ma. These lavas are thus of

Late Paleocene to Middle/Late Eocene ages, a result conformable with previous radiometric dating of volcanic rocks at Fildes Peninsula (see Smellie *et al.*, 1984; Birkenmajer, 1989a).

Two basaltic andesite plugs attributed to the Admiralty Bay Group were K-Ar dated at 91.5 \pm 2.3 Ma (?Late Cretaceous, K-Ar dilute date) and 54.2 \pm 1.1 Ma (Early Eocene, laser ⁴⁰Ar/³⁹Ar isochron age).

PETROGRAPHIC FEATURES

Petrographic characteristics of the samples (Fig. 9) were studied with microscope and the composition of major rock-forming minerals was determined with microprobe by the first author. Most of basic to intermediate lavas are porphyritic with plagioclase phenocryst content of 10% to 30%, however a few samples (such as A631) contain almost no phenocrysts. The plagioclase phenocrysts in basalt (e.g., A593) show normal zoning with bytownite core (An > 85%) and labradorite rim (An = 69% \pm). Labradorite-andesine occurs in basaltic andesite (e.g. A624) and andesine was only found in an andesitic sample (A674). Basaltic andesite

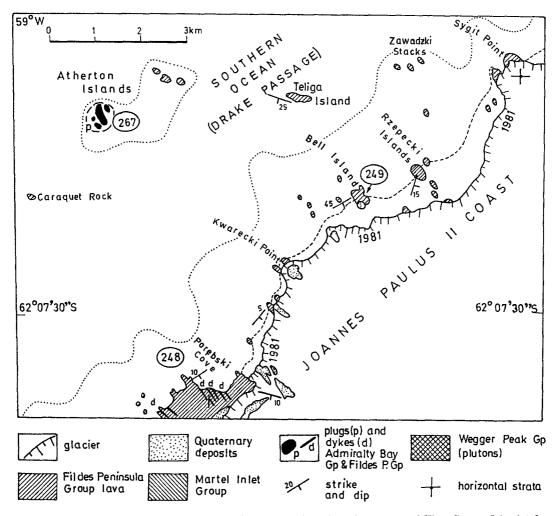


Fig. 3. Geological map of the area between Atherton Islands and northern coast of King George Island (after Birkenmajer, 1966). Location given in Fig. 1. Numbers denote sampling sites (see Table 1). Geological explanations refer to Figs 3-8

and andesite contain more clinopyroxene (augite) phenocrysts, while only a few orthopyroxene minerals are present in andesite (A674). The matrix of lava is composed predominantly of long lath-shaped plagioclase microlites ranging in composition from labradorite (A593) to andesine (A674), less frequent anhedral pyroxene grains and some opaque iron minerals, often showing intergranular texture. The altered dacitic lava is finely crystalline (A597, A598) with individual andesine phenocrysts and andesine microlites as well as a little brown volcanic glass (< 5%) occurring in groundmass.

Petrographic character of the basaltic to andesitic

rocks of the ABG plugs is much similar to that of the lavas. The rocks are usually oligophyric or microcrystalline (A630). Normal zoning is developed in plagioclase phenocrysts with bytownitic composition in the center and labradorite (A635) or andesine (A642) outside it. The matrix exhibits pilotaxitic or intergranular texture, composed predominantly of long lath-shaped plagioclase (A635) or andesine (A642) microlites, pyroxene grains, and some opaque iron minerals.

The granodiorite consists mainly of labradorite or andesine (50%), orthoclase (20%), quartz (10%), amphibole (5%-10%), clinopyroxene (<3%), and

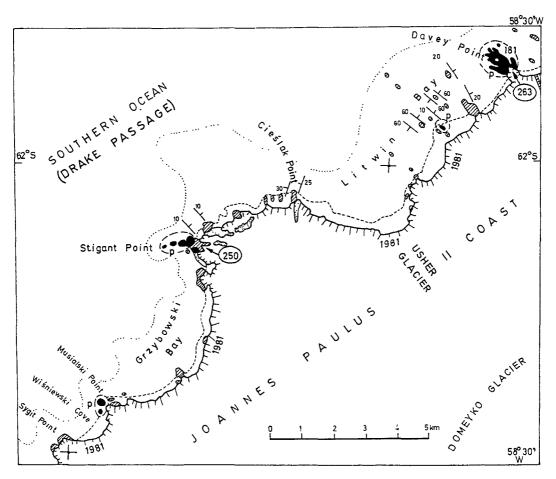


Fig. 4. Geological map of the area between Sygit Point and Davey Point, northern coast of King George Island (after Birkenmajer, 1996). Location given in Fig. 2. Numbers denote sampling sites (see Table 1). For explanation of geological symbols - see Fig. 3.

fine iron grains (<3%), sometimes with trace content of biotite, it shows a holocrystalline granitic texture. It should be pointed out, however, that the A573 granodiorite collected from North Foreland and consists of plagioclase (more than 30%), orthopyroxene (5%) and some clinopyroxene, with about 3% olivine phenocrysts (Fo=81%). The plagioclase phenocrysts range in composition from labradorite in the corn to andesine outwards, and the matrix includes oligoclase, pyroxene, anhedral quartz, and iron grains. The origin and significance of the forsterite , a foreign xenocryst associated with quartz, found in this granodiorite should be studied in detail.

PETROCHEMICAL CHARACTERISTICS

Major oxides of rocks were analyzed with XRF in Institute of Geology, Chinese Academy of Sciences (CAS) (Table 2). Trace and rare earth element contents, except for Nb, Y, V, were determined by INAA in the Application Division of the Institute of High Energy Physics, CAS (Table 3). Some samples contain higher water and volatile matter content due to chlorite and calcite alteration, therefore recalculated dry composition has been used in petrochemical study.

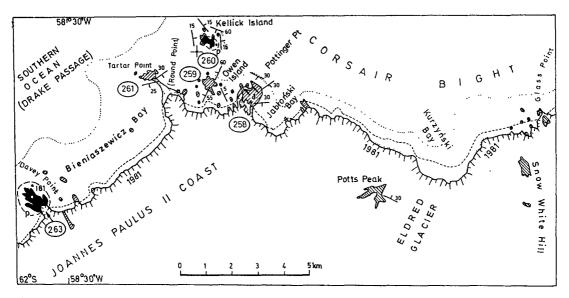


Fig. 5. Geological map between Davey Point and Glass Point, northern coast of King George Island (after Birkenmajer, 1996). Location given in Fig. 2. Numbers denote sampling sites (see Table 1). For explanation of geological symbols—see Fig. 3.

Site No	Sample No	Rock	Unit	Age (Ma)
248 Porebski Cove,	A-593	basalt lava	FPG	-
Fildes Pen.				
267 Atherton Isl.	A-642	basalt plug	ABG	91.5 ± 2.3*
249 Bell Island	A-597	dacite lava	FPG	_
250 Stigant Pt	A-598	dacite lava	FPG	57.4 ± 0.7
263 Davey Pt	A-635	basalt plug	ABG	52.4 ± 1
261 Tartar Pt	A-632	andesite lava	FPG	_
259 Owen Island	A-627	andesite lava	FPG	_
260 Kellick Island	A-630	basalt plug	ABG	
·	A-631	andesite lava	FPG	_
258 Pottinger Pt	A-624	andesite lava	FPG	51.5 ± 3
276 False Round Pt	A-662	andesite lava	FPG	46.7 ± 0.97
277 Ridley Island	A-663	granodiorite	WPG	39.4 ± 1.2*
	A-664	granodiorite	WPG	$35.8 \pm 1.1*$
280 Czeslaw Point,	A-674	andesite lava	FPG	41.9 ± 1.8
Brimstone Pk				
237 North Foreland	A-573	diorite	WPG	-

Table 1. List of igneous rock samples used for petrological and geochemical studies

Note: for radiometric dating, King George Island, northern coast radiometric dating by Hu et al., 1995a, b; Ridley Island dates from Birkenmajer et al., 1986a.

*: K-Ar age and the others: ⁴⁰Ar/³⁹Ar ages.

ABG - Admiralty Bay Group; FPG - Fildes Peninsula Group; WPG - Wegger Peak Group. For location of sites and samples see Figs 2-8

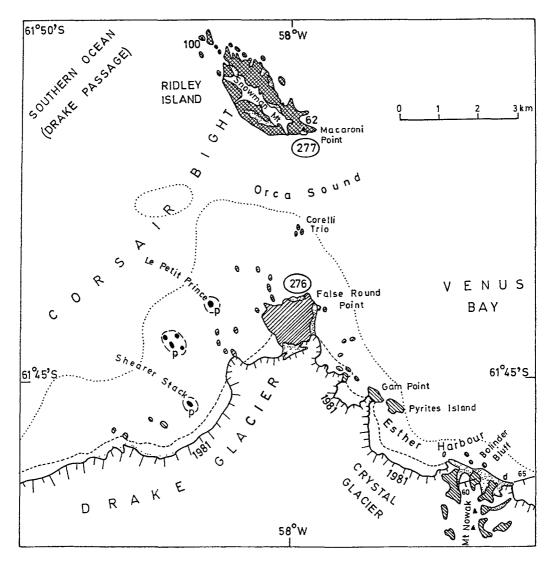


Fig. 6. Geological map of Ridley Island and the vicinity of False Round Point, northern coast of King George Island (after Birkenmajer, 1996). Location given in Fig. 2. Numbers denote sampling sites (see Table 1). For explanation of geological symbols—see Fig. 3.

Rock Series

Based on the composition of rocks (Table 2) and the Silicon-alkali chemical classification of igneous rocks (Cox *et al.*, 1979), the FPG lavas vary from basalt to dacite, ABG plugs include basaltic andesite and andesite, and the rock of WPG is basically granodiorite. All samples contain higher alumina content (Al₂O₃>17%), only the dacite has lower Al₂O₃content, which is, however, up to 16% also (Table 2). The contents of MgO, FeO and CaO are obviously decreasing and Na₂O, K₂O, and P₂O₅ increasing with increasing SiO₂, showing the evolution from basic to acid magma and the chemical affinity of different rocks.

All of studied rocks are subalkaline on the basis of SiO₂ and (Na_2O+K_2O) correlation (Irvine & Barager, 1971). On the discrimination plots of FAM (Fig. 2, Irvine and Barager, 1971) and Ti-Zr-Sr triangle diagram (Pearce and Cann, 1973), these

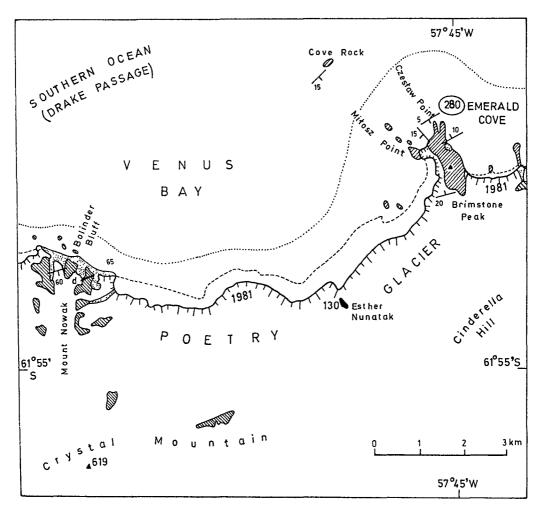


Fig. 7. Geological map of Venus Bay, northern coast of King George Island (after Birkenmajer, 1996). Location given in Fig. 2. Numbers denote sampling sites (see Table 1). For explanation of geological symbols—see Fig. 3.

rocks belong to calc-alkaline association. Furthermore, Trace element discrimination suggests that they are the calc-alkaline members formed in a volcanic arc environment (Fig. 10, Wood, 1980).

Rare Earth Element

The REE contents of 9 FPG samples vary greatly and increase along with silicon content increases. The lowest content, 35.96 ppm, was found in the A593 basalt, and the highest content of 124.52 ppm has been determined in A597 dacite. A630 basaltic andesite of ABG contains higher alkali and higher REE content, however, the REE contents of another two andesites are higher than that of FPG lavas, which are increasing with increasing silicon. The REE contents of the WPG intrusives are usually higher than the lava's (Table 3). The REE content of above rocks is compatible to that of the Cenozoic volcanic rocks in Fildes Peninsula and southern part of King George Island and the late Mesozoic volcanics of Livingston Island (Zheng *et al.*, 1991; Li *et al.*, 1992; Birkenmajer *et al.*, 1991; Zheng *et al.*, 1995a), which is at the same level of calc-alkaline rocks.

From the REE chondrite-normalized distribution patterns (Sun, 1982) (Fig. 11) and Table 3, it can be seen that the light REE of all samples was slightly enriched, obviously distinguishable from the flat or LREE depleted patterns of tholeiiete. Although the

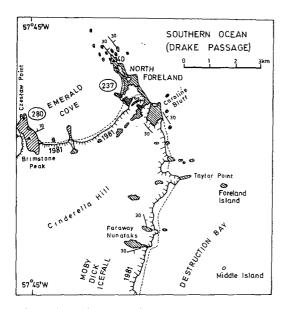


Fig. 8. Geological map of North Foreland and vicinity (after Birkenmajer, 1996). Location given in Fig. 2. Numbers denote sampling sites (see Table 1). For explanation of geological symbols—see Fig. 3.

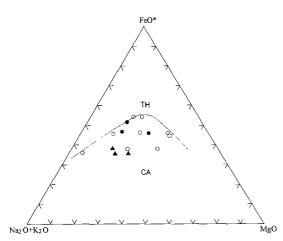


Fig. 9. F(FeO*) - A(Na₂O+K₂O) - M(MgO) diagram. The boundary between tholeiitic (TH) and calcalkaline (CA) series is after Irvine and Barager (1971). Circle (○): lava of FPG; solid circle (●): rock of ABG; solid triangle (▲): intrusives of WPG

FPG basalt has the lowest REE content and WPG granodiorite has the highest, they do not show any Eu anomaly. The very weak negative anomaly of

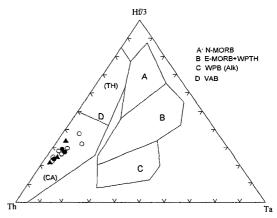


Fig. 10. Hf - Th - Ta triangle diagram to determine tectonic settings (after Wood, 1980). N-MORB: Normal Middle Ocean Ridge Basalt; E-MORB+WPTH: Enriched-Middle Ocean Ridge Basalt+Within Plate THoleiite; WPB (Alk): Within Plate Basalt (Alkaline); VAB: Volcanic Arc Basalt including THoleiitic and Calc-Alkaline. Symbols are the same as in Fig. 9.

Eu was found only in the basaltic andesite and andesite of FPG (Fig. 11). Besides the FPG basalt which shows lower $(Ce/Yb)_{CN}$ ratio, either lavas and intrusives display similar $(Ce/Yb)_{CN}$ ratio and the chondrite-normalized distribution patterns almost parallel to each other, reflecting the affinities of different rocks and the evolutionary trend of magma controlled by fractional crystallization (Fig. 11). The Eu anomaly is usually considered as the reflection of plagioclase fraction in magma generation process, however, there is basically no Eu anomaly in basalt or granodiorite, suggesting that plagioclase did not play an important role during magma evolution

Trace Element

Discussion on the trace element characteristics of rocks is based on the MORB (Pearce, 1983), and the spider diagrams are shown in Fig.12. It can be seen that, on the one hand, all rock are rich in LIL element, such as Rb, Ba and Th, and slightly enriched in mediate incompatible element Zr (D<0.2) on the level of MORB. On another hand, the distribution curves of rocks presented show the same shape, increasing from the FPG basalt to the WPG granodiorite, indicating the inherent genera-

56 Zheng Xiangshen · K. Birkenmajer

No.	1	2	3	4	5	6	7	8
Sam.N.	A631	A593	A627	A632	A662	A624	A674	A597
Loc.	Kellick	Porebski	Owen	Tartar	False R.	Pottinger	Czeslaw	Bell
	Island	Cove	Island	Pen.	Point	Point	Point	Island
Occ.	lava	lava	lava	lava	lava	lava	lava	lava
Group	FPG	FPG	FPG	FPG	FPG	FPG	FPG	FPG
SiO ₂	48.86	48.97	49.5	50.95	52.71	53.79	56.84	60.31
TiO ₂	1.22	0.7	0.42	0.9	0.69	0.76	0.65	1.04
Al_2O_3	15.33	17.92	17.37	18.11	16.78	17.72	17.67	15.76
Fe ₂ O ₃	5.2	5.56	2.08	3.84	3.67	2.74	4.31	4.88
FeO	4.73	3.49	4.38	3.82	4.42	5.05	1.43	2.61
MnO	0.22	0.14	0.15	0.15	0.13	0.13	0.11	0.12
MgO	3.77	6.68	5.67	2.31	5.65	3.9	3.44	2.17
CaO	7.04	10.88	6.66	9.74	9.21	6.12	6.33	5.04
Na ₂ O	2.78	2.92	4.14	3.07	2.52	2.89	3.82	4.3
K ₂ O	1.59	0.33	0.32	0.72	0.41	1.88	1.73	1.73
_{P2O} 5	0.22	0.08	0.07	0.15	0.1	0.13	0.14	0.18
H_2O	4.67	1.31	5.46	2.93	2.59	3.42	2.69	1.56
Loi	4.46	0.92	3.71	3.47	1.36	1.66	0.92	0.49
total	100.09	99.9	99.93	100.16	100.24	100.19	100.08	100.19
No.	9	10	11	12	13	14	15	
Sam.N.	A598	A630	A635	A642	A573	A664	A663	
Loc.	Stigant	Kellick	Davey	Atherton	North	Ridley	Ridley	
	Point	Island	Point	Island	Foreland	Island	Island	
Occ.	lava	plug	plug	plug	intrusive	intrusive	intrusive	
Group	FPG	ABG	ABG	ABG	WPG	WPG	WPG	
SiO ₂	64.16	49.82	53.84	57.2	58.29	58.7	59.48	
TiO ₂	0.8	1.21	0.73	1.55	0.69	0.87	0.71	
Al_2O_3	16.24	14.77	17.67	15.82	17.4	17.69	16.88	
Fe_2O_3	2.79	7.17	3.79	3.27	2.45	3.12	3.65	
						2 (0	0.67	
	1.52	3.27	4.27	5.07	3.65	2.69	2.67	
FeO	1.52 0.14	3.27 0.16	4.27 0.15	5.07 0.18	3.65 0.08	2.69 0.12	2.67 0.12	
FeO MnO								
FeO MnO MgO	0.14	0.16	0.15	0.18	0.08	0.12	0.12	
FeO MnO MgO CaO	0.14 0.49	0.16 3.01	0.15 4.49	0.18 2.93	0.08 3.89	0.12 3.03	0.12 2.8	
FeO MnO MgO CaO Na ₂ O	0.14 0.49 3.33	0.16 3.01 6.88	0.15 4.49 8.48	0.18 2.93 5.81	0.08 3.89 6.36	0.12 3.03 5.5	0.12 2.8 4.93	
FeO MnO MgO CaO Na ₂ O K ₂ O	0.14 0.49 3.33 4.47	0.16 3.01 6.88 5.13	0.15 4.49 8.48 3.45	0.18 2.93 5.81 4.68	0.08 3.89 6.36 4.45	0.12 3.03 5.5 4.33	0.12 2.8 4.93 4.23	
FeO MnO MgO CaO Na ₂ O K ₂ O P ₂ O ₅	0.14 0.49 3.33 4.47 2.17	0.16 3.01 6.88 5.13 0.85	0.15 4.49 8.48 3.45 0.89	0.18 2.93 5.81 4.68 1.49	0.08 3.89 6.36 4.45 1.8	0.12 3.03 5.5 4.33 2.38	0.12 2.8 4.93 4.23 2.57	
FeO MnO MgO CaO Na ₂ O K ₂ O	0.14 0.49 3.33 4.47 2.17 0.19	0.16 3.01 6.88 5.13 0.85 0.22	0.15 4.49 8.48 3.45 0.89 0.12	0.18 2.93 5.81 4.68 1.49 0.35	0.08 3.89 6.36 4.45 1.8 0.14	0.12 3.03 5.5 4.33 2.38 0.12	0.12 2.8 4.93 4.23 2.57 0.15	

Table 2. Chemical composition of the igneous rocks from the northern coast of King George Island

tion relationship of different rocks. It is worth considering that the depletion degree of Nb was increasing and the positive anomaly of Sr decreasing with the increase of the silica content in rocks, the transitional metal element Ti becoming greatly depleted (Fig. 12) and Cr, Ni strongly depleted (Table 3), this implies that the ferromagnesian minerals and the plagioclase crystallized from melt at same time.

The above petrochemical features as shown by major and trace element studies prove that the Tertiary volcanic and intrusive rocks exposed along the northern coast of King George Island are much compatible with the Mesozoic to Cenozoic volcanic

No.	1	2	3	4	5	6	7	8
Sam.N.	A631	A593	A627	A632	A662	A624	A674	A597
Cr	11.2	91	105	20.4	208	34.4	26.8	80.4
Ni	77.3	79.4	63.9	72	73.9	68.1	42.6	67
Co	26.6	37.4	30.7	22.3	30.1	23.1	13.5	15.6
Sc V*	31.1	35.4	22.9	29	30.7	24.4	11.9	24.6
V* Zn	393 8.15	280 8.49	199	287	248 7.82	279 7.17	190 27.5	228
Rb	46.3	37	6.79 9.07	7.51 6.3	13.8	42	27.5	56.5 37.5
Cs	4.45	0.381	3.92	1.8	3.32	2.31	0.623	0.737
Ba	213	186	95	227	302	329	347	396
Sr	382	461	775	576	473	507	518	445
Та	0.305	0.096	0.64	0.158	0.214	0.13	0.184	0.254
Nb*	0	0	22	19	11	14	24	7
Hf	5.26	1.68	1.51	2.77	2.94	3.97	3.64	5.68
Zr	130	82	66.3	214	182	110	121	119
Y*	12	8	12	13 2.32	9 2.19	18	16	16
Th	4.35	0.824	1	2.32	2.19	3.75	4.06	4.69
U La	1.65 28.9	0.454 6.03	0.571 6.55	0.701 15.7	0.698 11.9	1.23 17	1.27 18.1	1.57 24
Ce	49.8	12.6	14.2	34.3	23.7	36.6	38	51.4
Nd	23.8	8.6	8.49	19.9	14.4	20.7	18.4	29.2
Sm	6.01	2.4	2.06	4.96	3.7	4.54	4.15	6.33
Eu	1.89	0.872	0.83	1.59	1.14	1.12	1.22	1.88
Gd	5.95	2.61	1.99	4.62	3.69	4.37	3.96	6.1
Tb	0.954	0.46	0.347	0.712	0.643	0.719	0.654	0.985
Ho	1.21	0.585	0.412	0.815	0.891	0.885	0.802	1.21
Tm	0.492	0.231	0.15	0.316	0.328	0.316	0.292	0.441
Yb	3.04	1.37	0.876	1.86	1.97	1.84	1.67	2.6
Lu	0.451	0.2	0.125	0.267	0.273	0.256	0.232	0.372
No.	9	10	11	12	13	14	15	
Sam.N.	A598	A630	A635	A642	A573	A664	A663	
Cr	4.11	46.2	118	113	87	34.6	235	
Ni	43.2	75.2	71.2	68.5	107	61.2	62.4	
Co	4.18	24.2	29.5	15.1	18.9	16.8	18.8	
Sc V*	13.7 92	31.3 392	26.9 253	24.6 147	16.9 180	18.2 143	18.7 148	
Zn	25.2	8.12	233 7.56	55.4	26.8	27	44.1	
Rb	30.3	22.7	32.3	33.5	35	58.8	56.9	
Cs	1.05	1.64	2.58	1.16	1.21	1.63	1.18	
Ba	408	449	32	432	384	448	502	
Sr	260	503	725	455	501	532	494	
Ta	0.353	0.356	0.208	0.323	0.243	0.319	0.329	
Nb*	0	0	0	0	0	18	0	
Hf	3.12	5.11	3.9	5.7	4.43	9.26	6.53	
Zr	114	181	73.6	158	210	222	223	
Y*	21	18	12	18	17	18	25	
Th	1.88	4.14	3.98	4.44	4.27	5.77	7.46	
U	0.803	1.42	1.45	1.43	1.65	1.3	1.39	
		22.6	16.8	27.9	17.1 34	23.8	31.1	
La	13.5		25.2		54	50.9	62.1	
La Ce	30.1	45.8	35.3	61.6				
La Ce Nd	30.1 16.7	45.8 27.6	18.9	32.2	18.2	26.4	30	
La Ce Nd Sm	30.1 16.7 4.17	45.8 27.6 6.33	18.9 4.75	32.2 7.77	18.2 4.27	26.4 5.72	30 6.12	
La Ce Nd Sm Eu	30.1 16.7 4.17 1.5	45.8 27.6 6.33 1.67	18.9 4.75 1.4	32.2 7.77 2.5	18.2 4.27 1.39	26.4 5.72 1.62	30 6.12 1.63	
La Ce Nd Sm Eu Gd	30.1 16.7 4.17 1.5 4.46	45.8 27.6 6.33 1.67 6.17	18.9 4.75 1.4 4.26	32.2 7.77 2.5 7.2	18.2 4.27 1.39 4.46	26.4 5.72 1.62 4.98	30 6.12 1.63 5.51	
La Ce Nd Sm Eu Gd Tb	30.1 16.7 4.17 1.5 4.46 0.743	45.8 27.6 6.33 1.67 6.17 1.09	18.9 4.75 1.4 4.26 0.672	32.2 7.77 2.5 7.2 1.15	18.2 4.27 1.39 4.46 0.757	26.4 5.72 1.62 4.98 0.816	30 6.12 1.63 5.51 0.894	
La Ce Nd Sm Eu Gd Tb Ho	30.1 16.7 4.17 1.5 4.46 0.743 0.964	45.8 27.6 6.33 1.67 6.17 1.09 1.34	18.9 4.75 1.4 4.26 0.672 0.818	32.2 7.77 2.5 7.2 1.15 1.34	18.2 4.27 1.39 4.46 0.757 0.957	26.4 5.72 1.62 4.98 0.816 1.02	30 6.12 1.63 5.51 0.894 1.12	
La Ce Nd Sm Eu Gd Tb	30.1 16.7 4.17 1.5 4.46 0.743	45.8 27.6 6.33 1.67 6.17 1.09	18.9 4.75 1.4 4.26 0.672	32.2 7.77 2.5 7.2 1.15	18.2 4.27 1.39 4.46 0.757	26.4 5.72 1.62 4.98 0.816	30 6.12 1.63 5.51 0.894	

Table 3. Trace element contents of the igneous rocks from the northern coast of King George Island (ppm)

Analysed with INAA in the Application Division of Institute of High Energy Physics, CAS the element with * analysed with XRF in Institute of Geology, CAS

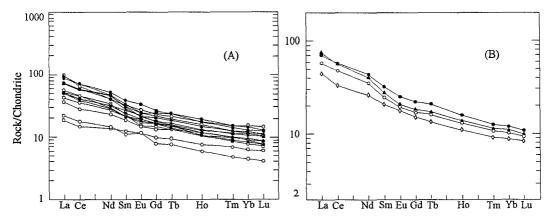


Fig. 11. Chondrite-normalized REE patterns of all samples (A) and average value (B). Rhombus (◊): average of FPG basalts; circle (○): average of FPG andesites, other symboles are the same as Fig. 9.

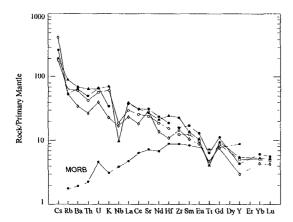


Fig. 12. Trace element spider diagram. Symbols are the same as in Fig. 11.

rocks of this island (Birkenmajer *et al.*, 1991; Zheng *et al.*, 1991; Li *et al.*, 1992) and also other islands of the South Shetland Islands (Smellie *et al.*, 1984; Zheng *et al.*, 1995a), all belonging to the South Shetland calc-alkaline magma arc formed during the subducting process of proto-Pacific ocean crust beneath Antarctic continent.

GEOCHEMISTRY AND MAGMA GENERATION DISCUSSION

Sr, Nd, Pb Isotope Composition

The Sr, Nd, Pb isotope composition of 6 fresh samples selected after petrochemical study (Table 4) were determined in the Isotope Division of Institute of Geology, CAS.

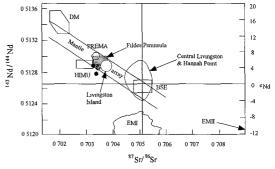


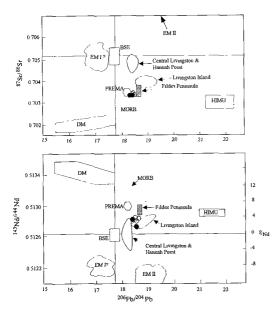
Fig. 13. ¹⁴³Nd/¹⁴⁴Nd - ⁸⁷Sr/⁸⁶Sr isotope correlation diagram. DM, depleted mantle; BES, bulk silicate Earth; EMI and EMII, enriched mantle; HIMU, mamtle with high U/Pb ration; PREMA, frequently observed PREvalent MAntle composition. Symbols are the same as in Fig. 9.

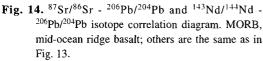
The isotope composition of these samples, both lavas and plugs, is almost the same: the ⁸⁷Sr/⁸⁶Sr ratios range from 0.7033 to 0.7035, ¹⁴³Nd/¹⁴⁴Nd ratio between 0.51278 and 0.51288 (Table 4), similar as in other Cenozoic volcanic rocks from Fildes Peninsula (Jin *et al.*, 1991; Li *et al.*, 1992), from the southern part of King George Island (Barbieri *et al.*, 1989; Birkenmajer *et al.*, 1991), and from the Mesozoic volcanic rocks in the eastern part of Livingston Island (Zheng *et al.*, 1995b). It differs from those of contaminated volcanic rocks of central Livingston and Hannah Point (Fig. 13). All results plot together on the ¹⁴³Nd/¹⁴⁴Nd vs ⁸⁷Sr/⁸⁶Sr isotope correlation diagram, within or nearby the

No.	1	2	3	4	5	6		
Sam.N.	A662	A624	A674	A597	A635	A642		
Rb(ppm)	8.10	34.57	28.98	35.67	27.77	32.35		
Sr(ppm)	472.302	499.060	723.096	476.058	696.971	554.504		
⁸⁷ Rb/ ⁸⁶ Sr	0.04951	0.70335	0.11569	0.21626	0.11501	0.16836		
(⁸⁷ Rb/ ⁸⁶ Sr)i	0.703494	0.703347	0.703360	0.703364	0.703331	0.703386		
(⁸⁷ Rb/ ⁸⁶ Sr)p	0.703557±23	0.703603±15	0.703508±22	0.703641±14	0.703478±23	0.703601±18		
Sm(ppm)	4.117	4.973	5.004	6.151	5.044	9.401		
Nd(ppm)	17.368	22.976	24.868	28.3	22.688	39.348		
¹⁴⁷ Sm/ ¹⁴⁴ Nd	0.143379	0.130894	0.121701	0.131449	0.134417	0.144502		
¹⁴³ Nd/ ¹⁴⁴ Nd	0.512862±10	0.512879±10	0.512875±8	0.512851±10	0.512868 ± 10	0.512775±9		
$\epsilon_{ m Nd}$	+6.6	+7.0	+6.9	+6.4	+6.7	+4.9		
²⁰⁶ Pb/ ²⁰⁴ Pb		18.570	18.671	18.653	18.533	18.648		
		± 0.005	±0.005	±0.005	±0.004	±0.003		
²⁰⁷ Pb/ ²⁰⁴ Pb		15.608	15.707	15.676	15.606	15.693		
		±0.013	±0.013	±0.018	±0.006	±0.011		
²⁰⁸ Pb/ ²⁰⁴ Pb		38.567	38.941	38.613	38.686	38.960		
		±0.021	±0.037	±0.032	±0.016	±0.027		

Table 4. Isotopic composition of the igneous rocks from the northern coast of King George Island

Determined by Isotope Division of Institute of Geology, CAS





Mantle array as defined by many MORB and OIB basalts, and near the frequently observed Prevalent Mantle (PREMA) composition (Fig. 13). It demonstrates that isotope composition of our rocks is

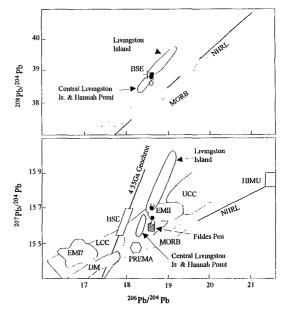


Fig. 15. ²⁰⁷Pb/²⁰⁴Pb - ²⁰⁶Pb/²⁰⁴Pb and ²⁰⁸Pb/²⁰⁴Pb - ²⁰⁶Pb/²⁰⁴Pb isotope correlation diagram. Symboles are the same as in Fig. 13.

close to that of their primary magma source. On the ⁸⁷Sr/⁸⁶Sr against ²⁰⁶Pb/²⁰⁴Pb and ¹⁴³Nd/¹⁴⁴Nd against ²⁰⁶Pb/²⁰⁴Pb correlation diagram (Fig. 14), the above primary igneous source feature is also well displayed. The plots of the rocks of the northern coast

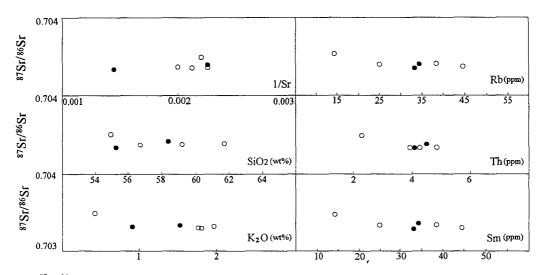


Fig. 16. ⁸⁷Sr/⁸⁶Sr vs 1/Sr, SiO₂, K₂O, Rb, Th, Sm correlation diagrams. Symboles are the same as in Fig. 9.

of King George Island, together with those of Fildes Peninsula (Jin *et al.*, 1991) and Livingston Island (Zheng *et al.*, 1995b), construct a negative correlation line nearly parallel to the 4.55 Ga geochron of the ²⁰⁷Pb/²⁰⁴Pb vs ²⁰⁶Pb/²⁰⁴Pb covariation diagram (Fig. 15), showing the magma evolutionary trend from PREMA to enriched mantle (EMII) composition. On the ²⁰⁸Pb/²⁰⁴Pb vs ²⁰⁶Pb/²⁰⁴Pb correlation diagram (Fig. 15), the projections of all rocks also show a positive relation with similar slope to NHRL. However, the Pb isotope composition is closer to the BSE value (Allegre *et al.*, 1988). Therefore, it seems that all our volcanic rocks are enriched in radiogenic Pb isotopes with the same ²⁰⁶Pb/²⁰⁴Pb background.

Igneous Source Character Determination

The chemical composition of igneous rocks, may be subjected to changs by subsequent geological and petrogenetic processes on their journey from the source region where the melt was being extracted from the mantle to their site of emplacement, during or after solidification. Therefore, Sr, Nd and Pb isotope ratios of magma are frequently used to identify reservoirs and particular petrological processes. Sr isotopic ratios of igneous rocks of northern coast in Livingston Island vary between 0.7033 to 0.7035 (Table 3) and follow the "Mantle array" (Fig. 13), that are equal to, even lower than, the value of uncontaminated basalt (0.704 \pm 0.002), suggesting that the magma was derived directly from upper mantle andwas otcotaminated by crustal material. The ε_{Nd} values of recent volcanic rocks are different, depending on their different tectonic settings: the value, ε_{Nd} =+12 is the representative of modern upper mantle and the mean of continental crust is about -15; they are complementing each other (Depaolo, 1981, 1988). The mantle-derived, uncontaminated magma has the $\varepsilon_{\rm Nd}$ value equal to, or above, zero and the value $\varepsilon_{Nd} < 0$ is considered to be an indicator of crust contamination. The average ε_{Nd} of the rocks from the northern coast of King George Island is $+6\pm$, implying that their magma was extracted directly from the upper mantle. Both the Sr and Nd isotopes also prove that the effusive and intrusive rocks of the northern coast of King George Island were derived directly from upper mantle.

Using ⁸⁷Sr/⁸⁶Sr vs 1/Sr correlation diagram, Brigueu *et al.* (1979) discussed the isotope differentiation during magma evolving process. The ⁸⁷Sr/⁸⁶Sr ratios will express a near-horizontally linear relation with 1/Sr ratios when no foreign material entered, because of too small influence on Sr isotopic composition caused by crystal differentiation and partial melting. Once the crust materials mixed with primary magma, the ⁸⁷Sr/⁸⁶Sr ratios of rocks will obviously increase and a positive linear relation between the ⁸⁷Sr/⁸⁶Sr ratios and Si, Rb, Ba, K, or Sr will prevail. Fig 16 shows the relationship

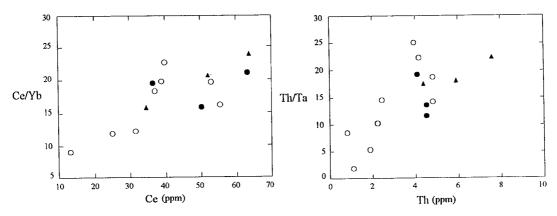


Fig. 17. Ce/Yb - Ce and Th/Ta-Th diagrams. Symboles are the same as in Fig. 9.

of 1/Sr, SiO_2 , K_2O , Rb, Th and Sm to ${}^{87}\text{Sr}/{}^{86}\text{Sr}$ ratio. It can be clearly seen that the 87Sr/86Sr ratios of rocks keep unchanged and construct horizontal correlation lines with all reference elements, improving magma almost uncontaminated (Fig. 16).

Magma Generation Process

The magma generation process of the rocks in northern coast of King George Island have been discussed by using the H/M vs H bivariate diagram (Fig.17) proposed by Treuil et al., (1975). Here, H is a highly incompatible element, such as Th, Ta, La, Ce with bulk partition coefficient less than 0.1, M is mediate incompatible (D=0.2-0.5), such as Zr, Hf, Yb, Sm. On these bivariate plots, the slope of correlation line defined by fractional crystallization nearly equals to zero and that by equilibrate partial melting is over zero. The different slopes indicate different magma sources (Saunders et al., 1988).On the Th/Ta-Th and Ce/Yb-Ce correlation diagrams (Fig. 17), all plots of FPG, ABG, and WPG are distributed along the same trend, and the slopes of the distribution line are higher than zero, suggesting that the rocks of differet lithostratigrapic units from different locations were derived from same magma sources by partial melting of mantle material (Fig. 17), with fractional crystallization.

CONCLUSION

The magmatic processer in the South Shetland Island arc continued from Late Mesozoic to Cenozoic time with the igneous rocks becomig younger and younger northeastwards. They represent high-Al basalt, basaltic andesite, andesite and dacide (rhyolite) association belonging to the calcalkaline magmatic arc. The volcanic activity in Byers Peninsula and Cape Shirreff, Livingston Island started in Early Cretaceous, (Smellie et al., 1984; 1995; Zheng et al., 1995a,b), and continued during Late Cretaceous and Tertiary in King George Island (Fildes Peninsula - Zheng et al., 1991; Li et al., 1992; southern part of the islad -Birkenmajer et al., 1991). The volcanic rocks studied in this paper are closely comparable with those from other parts of King George Island both in petrography and in petrochemistry. The trace element and isotope geochemistry studies proved that the rocks of the northern coast of this island all have the same isotopic composition as mantle materials indicating that there was no crust component contamination. The FPG lavas and the ABG plugs, as well as the WPG granodiorites are all of calc-alkaline characteristics. They might be directly generated by partial melting of upper mantle, deriving from the same simple magma source during the Late Mesozoic to Cenozoic subduction of proto-Pacific oceanic crust beneath Antarctic continent.

ACKNOWLEDGEMENTS

This work is a part of the Sino-Polish collaborative research on Antarctic geology, supported by National Science & Technology Committee of China (85-03-04) and CAS (KJ85-08-03). Financial support was also provided by FNSC (49172092), the Present Fund of CAS, and the Education Bureau of CAS. The authors gratefully thank Prof. E Molan and Dr. Zhou Dejin for their useful cooperation. Professors Huang Xuan, Xu Ronghua and other colleagues of the Institute of Geology, CAS as well as Miss. Han Song and Jia Xiuqin and others from the Application Division of Institute of High Energy Physics, CAS gave assistance in the determiation of isotope composition, trace element, and REE.

REFERENCES

- Allegre, C.J., Lewin, E. & Dupre, B. (1988): A coherent crust-mantle model for the uranium-thorium-lead isotopic system. Chem. Geol., 70: 211-234.
- Barbieri, M., Birkenmajer, K., Delitala, M.C., Francalanci, L., Narebski, W., Nicoletti, M., Peccerillo, A., Petrucciani, C., Todaro, M.L., Tolomeo, L. & Trudu, C. (1989): Preliminary petrological, geochemical and Sr isotopic investigation on the Mesozoic to Cainozoic magmatism of King George Island, South Shetland Islands(West Antarctica). Mineralogica et Petrographica Acta, 32: 37-49.
- Birkenmajer, K. (1983): Late Cenozoic phases of block faulting on King George Island, South Shetland Islands, West Antarctica. Bulletin de l'Academie Polonaise des Sciences, Terre, **30:** 21-32.
- Birkenmajer, K., (1989a): A guide to Tertiary geochronology of King George Island, West Antarctica. Polish Polar Res., 10 (3-4): 555-579.
- Birkenmajer, K. (1989b): King George Island. In: Dalziel, I.W.D. ed. Tectonics of the Scotia arc, Antarctica. Field trip guidebook, T180. Washington, D.C., American Geophysical Union, 114-121.
- Birkenmajer, K., (1996): Geology of the northern coast of King George Island, South Shetland Islands (West Antarctica). Stud. Geol. Polon., 110 (in press).
- Birkenmajer, K. & Narebski, W. (1981): Tertiary calcalkaline ısland-arc volcanic suite of the South Shetland Islands (West Antarctica). Bulletin de l'Academie Polonaise des Sciences, Terre, 28(4): 291-302.
- Bırkenmajer, K., Narebski, W., Nicoletti, M. & Petrucciani, C. (1983a): K-Ar ages of Jurassic volcanics and Andean intrusions of King George Island, South Shetland Islands (West Antarctica). Bulletin de l'Academie Polonaise des Sciences. Terre, **30(3-4):** 121-131.
- Birkenmajer, K., Narebski, W., Nicoletti, M. & Petrucciani, C. (1983b): Late Cretaceous through Late Oligocene K-Ar ages of the King George Island

Supergroup volcanics, South Shetland Islands (West Antarctica). Bulletin de l'Academie Polonaise des Sciences. Terre, **30(3-4):** 133-143.

- Birkenmajer, K., Gazdzicki, A., Kreuzer, H., & M° ler, P. (1985): K-Ar dating of the Melville Glaciation (Early Miocene) in West Antarctica. Bulletin of the Polish Academy of Sciences. Earth Sciences, 33(1-2): 15-23.
- Birkenmajer, K., Delitala, M.C., Narebski, W., Nicoletti, M. & Petrucciani, C. (1986a): Geochronology and migration of Cretaceous through Tertiary plutonic centres, South Shetland Islands (West Antarctica): subduction and hot spot magmatism. Bulletin of the Polish Academy of Sciences. Earth Sciences, 34(3): 243-255.
- Birkenmajer, K., Delitala, M.C., Narebski, W., Nicoletti, M., & Petrucciani, C. (1986b): Geochronology of Tertiary island-arc volcanics and glacigenic deposits, King George Island, South Shetland Islands, Antarctica. Bulletin of the Polish Academy of Sciences. Earth Sciences, 34(3): 257-273.
- Birkenmajer, K., Kaiser, G., Narebski, W., Pilot, J., & R1—ler, H.J. (1986c): The age of magmatic complexes of the Barton Horst, King George Island (South Shetland Islands, West Antarctica), by K-Ar dating. Bulletin of the Polish Academy of Sciences. Earth Sciences, 34(2): 139-155.
- Birkenmajer, K., Soliani, E., Jr. & Kawashita, K. (1988): Early Miocene K-Ar age of volcanic basement of the Melville Glaciation deposits, King George Island, West Antarctica. Bulletin of the Polish Academy of Sciences. Earth Sciences, 36(1): 25-34.
- Birkenmajer, K., Soliani, E. & Kawashita, K. (1990): Reliability of potassium-argon dating of Cretaceous
 Tertiary island-arc volcanic suites of King George Island (West Antarctica). Zentralblatt für Geologie und Paläontologie Teil 1, 1990(1-2): 127-140.
- Birkenmajer, K., Francalanci, L. & Peccerillo, A. (1991): Petrological and geochemical constraints on the genesis of Mesozoic-Cenozoic magmatism of King George Island, South Shetland Islands, Antarctica. Antarctic Science, 3(3): 293-308.
- Brigueu, L., et al. (1979): Nd-Sr systematics and crustal contamination models for calc-alkaline igneous rocks, Earth Planet Sci. Lett., **43**: 385-396.
- Cao, L. (1989): Late Cretaceous sporopollen flora from Half Three Point on Fildes Peninsula of King George Island, Antarctica. In Guo, K. and others, eds., Proceedings of the International Symposium on Antarctic Research. Beijing, China Ocean Press, for the Chinese Committee on Antarctic Research, 151-156.
- Cao, L. (1990): Discovery of late Cretaceous palynoflora

from Fildes Peninsula, King George Island, Antarctica, and its significance. Acta Palaeontologica Sinica, **29(2)**: 140-146. [In Chinese with English summary]

- Cao, L. (1992): Late Cretaceous and Eocene palynofloras from Fildes Peninsula, Kıng George Island (South Shetland Islands), Antarctica. In Yoshida, Y., Kaminuma, K. & Shiraishi, K., eds., Recent Progess in Antarctic Earth Science. Tokyo, Terra Scientific Publishing, 363-369.
- Cox, K.G. Bell J.D. and Pankhurst, R.J. (1979): The Interpretation of Igneous Rocks, George Allen and Unwin, London.
- Depaolo, D.J. (1981): Neodymium isotopes in the Colorado Front Range and crust-mantle evolution in the Proterozoic, Nature, 291: 193-196.
- Depaolo, D.J. (1988): Neodymium 1sotope geochemistry: an introduction, Springer Verlag, New York.
- Grikurov, G.E., Krylov, A. Ya., Polyakov, M.M., and Tsovbun, Ya. N. (1970): Vozrast porod v Severnoi chastı Antarkticheskogo poluostrova i na Yuzhnykh Shetlandskikh ostrovakh (po dannym kaliyargonovogo metoda,. Informationnyy Byulleten Sovetskoy Antarkticheskoy Ekspeditsii. 80, 30-33. (English translation: Age of rocks in the northern part of the Antarctic Peninsula and on the South Shetland Islands, according to potassium-argon data, Information Bulletin. Soviet Antarctic Expedition, 80, 61-63.)
- Hu, S., Zheng, X., Dai, D. & Pu, Z. (1995a): 40Ar/39Ar isochron dating on a microscope scale of A635 basalt from the northern coast of King George Island, Antarctica by using a continuous laser system and a mass-spectrometer. Acta Petrologica Sinica, 11(3), 306-311.[In Chinese with English summary]
- Hu, S., Zheng, X., E, M. & Birkenmajer£[•]K. (1995b): ⁴⁰Ar/³⁹Ar and K-Ar age datings on the volcanic rocks in northern coast of King George Island, West Antarctica. Antarctic Research [Chinese edition], 7(4), 19-31. [In Chinese with English summary]
- Irvine, T.N. & Barager, W.R.A. (1971): A guide to the chemical classification of the continental volcanic rocks. Can. J. Earth Sci., 8, 523-548.
- Jin, Q., Kuang, F., Ruan, H. & Xing, G. (1991): Island arc volcanism and magmatic evolution in Fildes Peninsula, King George Island, Antarctica. In: Abstracts. Sixth International Symposium on Antarctic Earth Sciences, Ranzan-machi, Saitama, Japan, September 1991. Tokyo, National Institute of Polar Research, 250-255.
- Kawashita, K. & Soliani, E., Jr. (1988): Rb-Sr isochron diagram for the Znosko Glacier Formation (Cardozo

Cove Group), Admiralty Bay, King George Island, Antarctica. Serie Cientifica, Instituto Antartico Chileno, No. 38, 59-66.

- Li, Z., Zheng, X., Liu, X., Shang, R., Jin, Q. & Wang, B. (1992): Volcanic rocks of Fildes Peninsula, King George Island, West Antarctica. Science Press. Beijing. 1-116.
- Pankhurst, R.J. & Smellie, J.L. (1983): K-Ar geochronology of the South Shetland Islands, Lesser Antarctica: apparent lateral migration of the Jurassic to Quaternary island arc volcanism. Earth and Planetary Science Letters, 66: 214-222.
- Pearce, J.A. (1983): Role of the sub-continental lithosphere in magma genesis at active continental margins. In: C.J.Hawkesworth & Norry, M.J. eds. Continental Basalts and Mantle Xenoliths, 230-249. Shiva, Orpington (London), and Birkhauser Boston, Cambridge, Massachusetts.
- Pearce, J.A. and Cann, J.R. (1973):Tectonic setting of basic volcanic rocks determined using trace element analyses, Earth and Planetary Science Letters, 19, 290-300.
- Saunders, A.D., Norry, M.J. & Tarney, J.(1988): Origin of MORB and chemically depleted mantle reservoirs: trace element constraints, J. Petrol., Special Lithosphere Issue, 415-445.
- Shen, Y. (1989): Palaeontological evidences of the Late Cretaceous volcanic strata in Fildes Peninsula, King George Island, Antarctica. Antarctic Research [Chinese edition], 1(3), 25-33. [In Chinese with English summary]
- Smellie, J.L., Pankhurst, R.J., Thomson, M.R.A. & Davies, R.E.S. (1984): The geology of the South Shetland Islands: VI. Stratigraphy, geochemistry and evolution, Brit. Antarctic Surv. Sci. Rep., 87, 85pp.
- Smellie, J.L., Liesa, M., Muñoz, J.A., Sabat, F., Pallàs, R. & Willam, R.C.R. (1995): Lithostratigraphy of volcanic and sedimentary sequences in central Livingston Island, South Shetland Islands, Antarctic Science, 7(1), 99-113.
- Sun, S.S. (1982): Chemical composition and origin of the Earth's primitive mantle, Geochim. Cosmochim. Acta, 46, 179-192.
- Soliani, E., Jr., Kawashita, K., Fenstersetfer, H., Hansen, M.A. & Troian, F. (1988): K-Ar ages of the Winkel Point Formation (Fildes Peninsula Group) and associated intrusions, King George Island, Antarctica. Serie Cientifica, Instituto Antartico Chileno, 38, 133-139.
- Treuil, M.& Joron, J.M. (1975): Utilisation des elements hygromagmatophiles pour la simplifications de la modelisation quantitative des precessus magmatiques, Soc. Ital. Miner. Petrol, 31, 125-147.

- Wood, D.A. (1980): The application of a Th-Hf-Ta diagram to problems of tectonomagmatic classification and to establishing the nature of crustal contamination of basaltic lavas of the British Tertiary volcanic province, Earth and Planetary Science Letters, 50, 11-30.
- Zheng, X., Liu, X. & Yang, R. (1988): The petrological characteristics of Tertiary volcanic rocks in Great Wall Station area, West Antarctica. Acta Petrologica Sinica, No. 1, 34-47. [In Chinese with English summary]
- Zheng, X., Molan, E., Liu, X., Zhu, M. & Li, J. (1991): The volcanic geology, petrological characteristics and the formation and evolution of the Tertiary volcanic rocks from the Great Wall Station area, King George Island, West Antarctica. Antarctic Research [Chinese edition], 3(2): 10-106. [In Chinese with

English summary]

- Zheng, X., Sàbat, F., Casas, J.M. & Pallàs, R. (1995a): Petrochemistry of the Mesozoic-Cenozoic volcanic rocks from the central part of Livingston Island, West Antarctica, Antarctic Research [Chinese edition], 7(2): 1-17. [In Chinese with English summary].
- Zheng, X., Sàbat, F., Casas, J.M. & Pallàs, R. (1995b): The volcanic geology of Livingston Island, West Antarctica: A summary. Antarctic Research [Chinese edition], 7(3), 18-29. [In Chinese with English summary].
- Zhu, M., Molan, E., Liu, X. & Zheng, X. (1992): Isotopic age and stratigraphical correlation of volcanic rocks in Fildes Peninsula, King George Island. Antarctic Research [Chinese edition], 3(1): 60-70 [In Chinese with English summary].